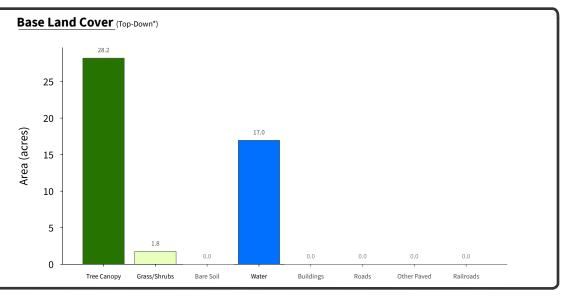
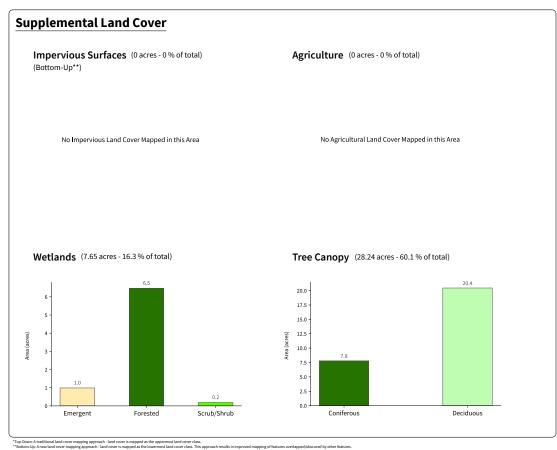
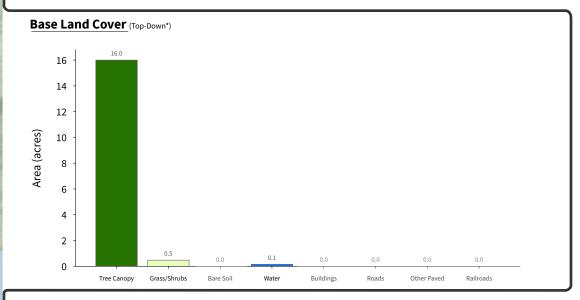
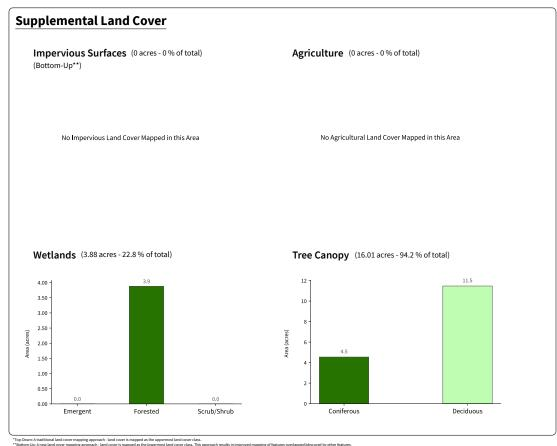
Round (Sheffield) Waterbody + Tributary 100ft Buffer 0.4 Miles



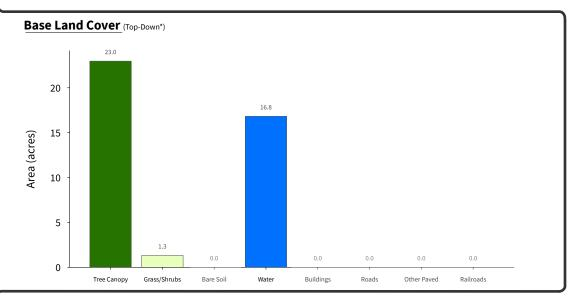


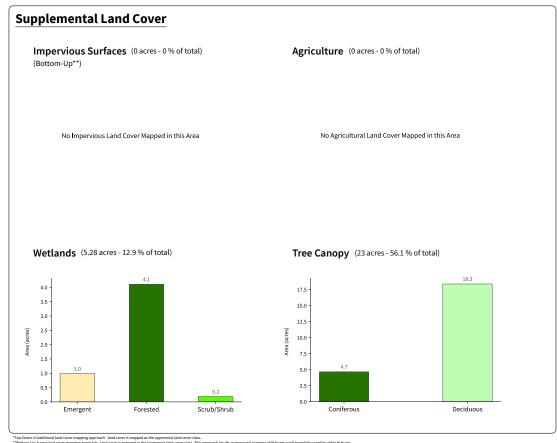
Round (Sheffield) Waterbody 250ft Buffer 0.1 Miles





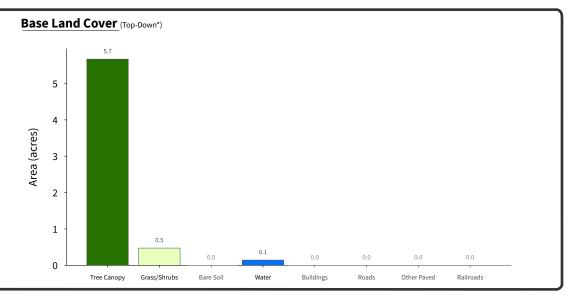
Round (Sheffield) Tributary 100ft Buffer 0.3 Miles

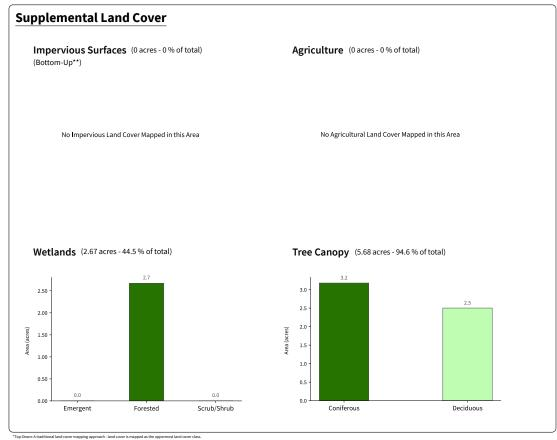




Round (Sheffield) Waterbody 100ft Buffer 0.1 Miles

High-Resolution Land Cover Summary





"Top Down: A traditional land cover mapping approach - land cover is mapped as the uppermost land cover class.
"Bottom-Up: A new land cover mapping approach - land cover is mapped as the lowermost land cover class. This approach results in improved mapping of features overlapped/obscured by other features.
See Upi MSI. Hill-Resolution Land Cover 2018 Recort for more detail.

Round (Sheffield) Watershed 348 acres 0.4 Miles

