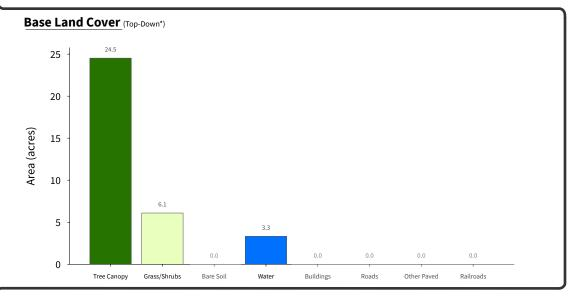
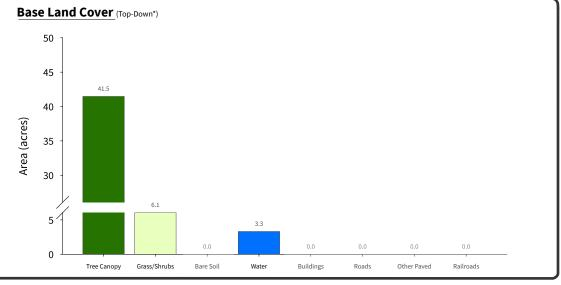
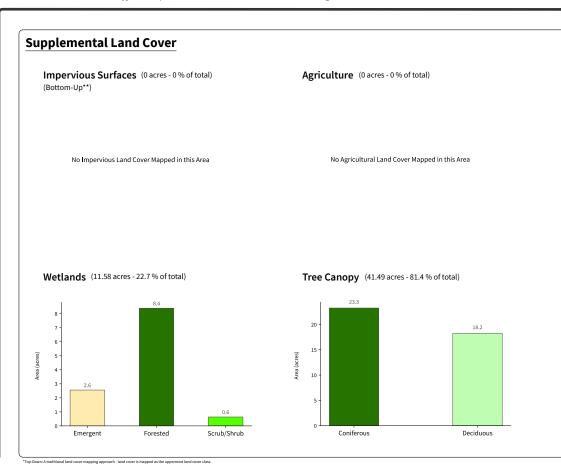
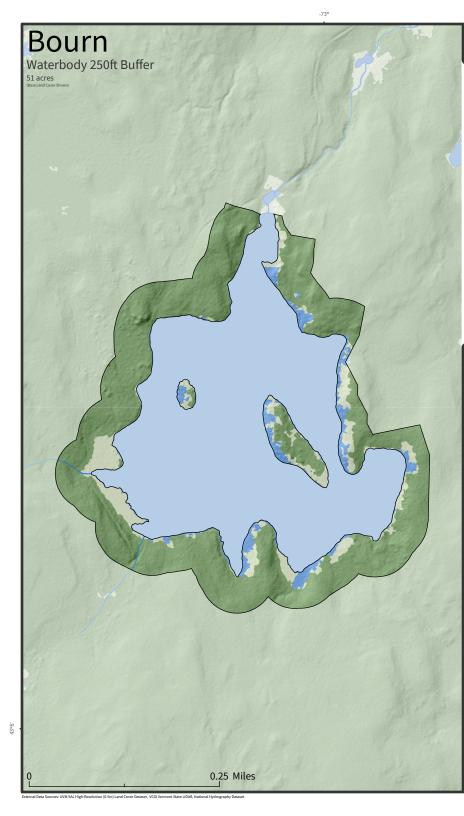
Bourn Waterbody + Tributary 100ft Buffer 0.3 Miles





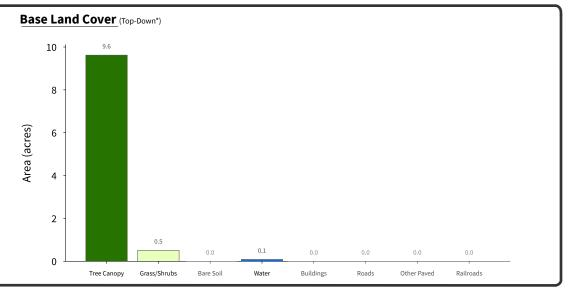


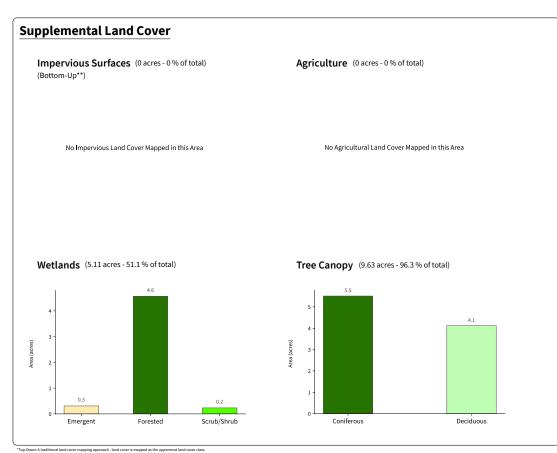




Bourn Tributary 100ft Buffer 0.15 Miles

High-Resolution Land Cover Summary





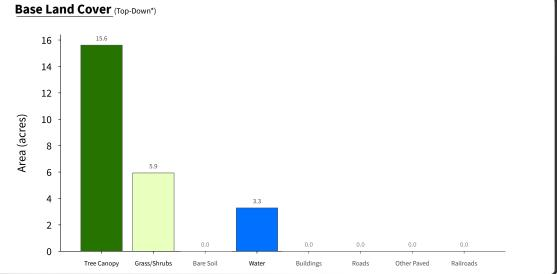
*Top- Down: A traditional land cover mapping approach - land cover is mapped as the uppermost land cover class.

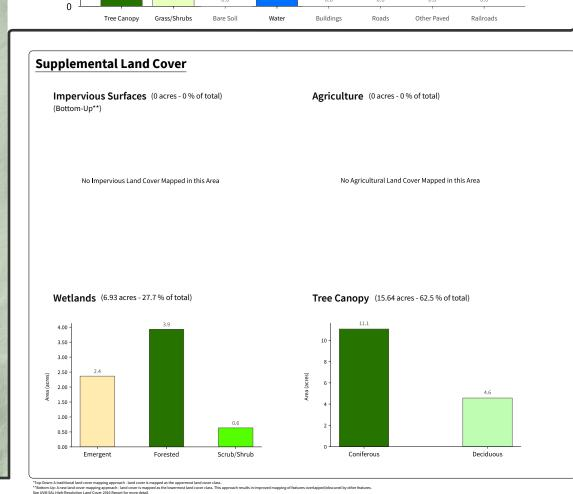
**Bottom-Up: A new land cover mapping approach - land cover is mapped as the lowermost land cover class. This approach results in improved mapping of features overlapped/obscured by other features.

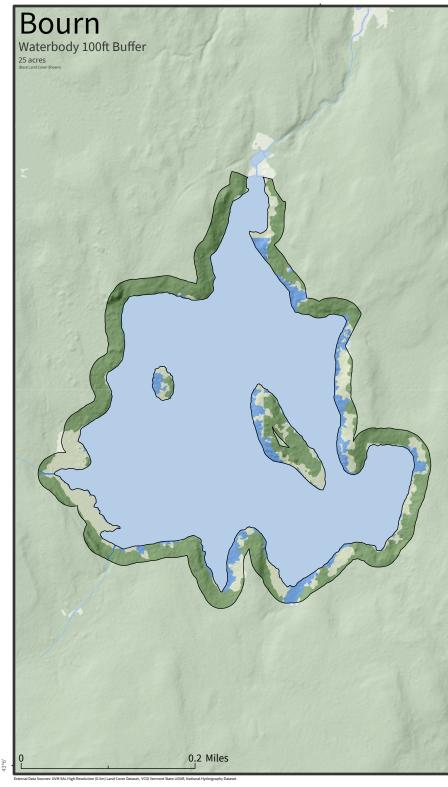
**Bottom-Up: A new land cover mapping approach - land cover is mapped as the lowermost land cover class. This approach results in improved mapping of features overlapped/obscured by other features.

**Bottom-Up: A new land cover mapping approach - land cover is mapped as the uppermost land cover class. This approach results in improved mapping of features overlapped/obscured by other features.

**Bottom-Up: A new land cover mapping approach - land cover is mapped as the uppermost land cover class. This approach results in improved mapping of features overlapped/obscured by other features.







Bourn Watershed 216 acres 0.4 Miles

